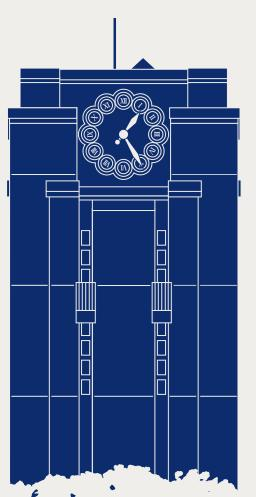
KYOTO UNIVERSITY WALKING MAP

English edition



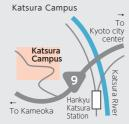
Welcome to **Kyoto University**

Kyoto University was established in 1897 as the second Imperial University in Japan. The University has three large campuses, and the Main Campus is filled with history and charm that remains since its foundation. There are many unique buildings that reflect the passage of eras, and some of these have been designated as Important Cultural Properties, or Registered Tangible Cultural Properties. This map introduces the history and highlights of that Yoshida Campus. While here, experience the "Kyoto University style". Cultivated from the Philosophy of "Academic Freedom".

Yoshida Campus



Other Campuses



In their fourth year, many students This campus has four laboratories. Some in the Faculty of Engineering travel



of the students in the Faculty of Agriculture and Faculty of Engineering

Short Tour Architectual Tour

even if it is from the outside. This course is of our predecessors and to take on their own

- Rakuyu Kaikan MAP 4-D
- Faculty of Integrated Human Studies Main Gate MAP 3-E
- Main Campus Main Gate MAP 3-E
- Former Petrochemistry Course classroom (Southwest side) MAP 2-8
- Former Faculty of Engineering Department of Civil Engineering Historic Building MAP 1-EF

- Former Head Office of the Forest Research Station MAP 3-G
- Center for Informatics

Gourmet Tour

There are a lot of dining halls, cafes, and restaurants at Kyoto University open to the general public. Each campus has its own characteristics. We recommend selecting a different place to suit your preferences: Do you want to: "Eat everything on the menu?" "Become totally like a Kyoto University student?" "Celebrate a small anniversary?"

- · Central Cafeteria MAP 2-E
- · Café-Restaurant Camphora MAP 2-E
- · Restaurant La Tour MAP 2-E
- · Tully's Coffee Kyoto University Clock Tower Store MAP 2-E
- · Cafeteria Renais MAP 2-D
- · Yoshida Cafeteria MAP 3-D
- · North Dining Hall MAP4-G
- · South Dining Hall MAP 3-B



Right: The Daily Special Café-Restaurant Camphora

Scenic Tour

It is possible to feel the changing seasons by viewing the different flowers and plants at Kyoto University. There is no doubt that photogenic scenes can be found, against the backdrop of the historical buildings around campus.

- · Camphor Tree in front of the Clock Tower MAP 2-E
- · Faculty of Medicine Street MAP 2-B
- · Promenade MAP 3-E
- · Behind the Clock Tower MAP 2-E
- · In front of Faculty of Science Bldg. No 6 MAP4-G
- · Lake Biwa Canal MAP 3-H


Neighborhood Tour

The historical city of Kyoto is dotted with more than 2,000 Shinto shrines and Buddhist temples These include the 17 cultural assets such as Kinkaku-ji, Kiyomizu-dera, and Nijo Castle that comprise the "Historic Monuments of Ancient Kyoto" World Heritage Sites. Yoshida Campus is outside the busy commercial area of Kyoto City, in a calm environment that retains the atmosphere of the ancient city. This makes it possible to enjoy the charm of Kyoto, while conducting research.

- · Kamogawa River MAP 3.4-A
- Yoshida Shrine MAP 3-F
- · Imadegawa St. MAP 1-E.F
- · Lake Biwa Canal MAP3-H



The University's first President, Hiroji Kinoshita, firmly believed in the values of freedom of academic inquiry and student independence. In his remarks at the University's first entrance ceremony he said, "University students should live by the principles of self-reliance and selfrespect and we should expect them to be independent." This spirit of valuing autonomy continues to this day, embodied by the philosophy of Scholarly Freedom.



Today, Kyoto University has 10 faculties, 18 graduate schools, over 30 research and training facilities and hosts more than 60 overseas centers. It has sent over 210,000 graduates into the world, who are active in both academia and business. The University continues to support original and advanced research, producing multiple recipients of global prizes.

The more you know about **Kyoto University**

Kyoto University was founded in 1897. For over 120 years, it built a history with Yoshida campus at its core. Many of the buildings from the time of its foundation still remain and are in use today as teaching and/or administrative buildings. Throughout the years, many things at Kyoto University have changed. Did you know that the original Camphor Tree fell down during the 1934 Muroto Typhoon? The current tree is a second generation, and was replanted in 1935. Also, there used to be a completely different building where the clock tower is now. Yoshida Campus still retains the atmosphere of that time, while continuing to evolve.





◆ Desember · Special Entrance Examination

A year at

Kyoto University

June · University Foundation Day (June 18)

Kyoto University Academic Day

(May be held only online)

Kouhousai Festival (May be held only online)

• April · Entrance ceremony

August · Open Campus

- lanuary · The Common test for University
- February · Kyoto University General Entrance Examination
- ♦ **March** Entrance examination results
 - announcement Degree Conferment Ceremony

Special Entrance Examination

- Graduation ceremony
- Special Entrance Examination











Kyoto University souvenir "College T-shirt"

Main Campus Main Gate (MAP 3-E) / Clock Tower Centennial Hall (MAP 2

This is an introductory tour for people new to

Kyoto University. It is possible to walk around and

see the major spots on campus in a short period of

time. This course is recommended for people who

want to go around Kyoto University efficiently.

· Main Campus Main Gate MAP 3-E

· Faculty of Law and Faculty

· Sonjo-do MAP 2-D

· Clock Tower Centennial Hall MAP 2-E

of Economics Main Building MAP 2-E

· Faculty of Letters Exhibition Hall MAP 2-E

· Former Faculty of Engineering Department

· Former Faculty of Engineering Department

of Architecture Historic Building MAP 1-F

of Civil Engineering Historic Building MAP 1-EF

This tour features points on campus such as historical architecture statues, monuments, and memorial trees. The buildings are worth looking at recommended for people who want to come into contact with the undertakings and achievements research themes with even greater passion.

Here are five tours for you to feel the different charms of Kyoto University. The more you walk, the more the University becomes visible!

- Sonjo-do MAP 2-D
- Faculty of Letters Exhibition Hall MAP 2-E
- Former Faculty of Engineering Department of Architecture Historic Building MAP 1-F
- Faculty of Agriculture Front Gate MAP4-G
- in East Asian Studies MAP 3-4-H

Left: Kebab from Cafeteria Renais



There are benches throughout Campus providing rest for students.



Kyoto University is surrounded by a peaceful environment

Kamogawa River (MAP 3.4-A)





